BELLTOWN COMMUNITY COUNCIL

March 9, 2016

noterfro

ELLIOTT BAY

Elliott Bay Seawall Project Phase 2

Elliott Bay Seawall Project Phase 1 (2013-2017)

Seattle Multimodal Terminal at Colman Dock Project (2017-2022)

Waterfront Seattle Phase 1 (2019+)

> SR 99 Tunnel Project (2011-2018)

WATERFRONT SEATTLE PHASE 1 AREA ELLIOTT BAY SEAWALL PROJECT PHASE 1 ELLIOTT BAY SEAWALL PROJECT PHASE 2 SR 99 TUNNEL PROJECT

SEATTLE MULTIMODAL TERMINAL AT COLMAN DOCK PROJECT

PARTNER PROJECTS

Project construction dates are tentative and subject to change

Sources: City of Seattle GIS, Google maps, SDOT 2010 Bike Map, RCMA 2002 Urban Design Assessment

OT LANT STREET SHIT

WATERFRONT SEATTLE A NEW DESTINATION PARK



LEGEND

- SEATTLE PARKS
- O DESTINATION PARKS













PROJECT OVERVIEW





WATERFRONT PHASE 1

- Alaskan Way + Cycle Track [south of Union]
- Alaskan Way/Elliott Way + Cycle Track (north of Union) 1.
- 2. Promenade
- Overlook Walk 3.
- Marion Street Ped Bridge (Alaskan ROW to Western) 4
- Columbia Streetscape 5.
- Seneca Restoration [WSDOT only] 6
- 7. Blanchard ROW
- Lenora Street Bridge Improvement 8.
- 9 Waterfront Park
- 10. Lower Union + Western Intersection
- 11. Pike Pine Improvements
- Main + Washington Streets 12.

FUTURE PHASE

- Pier 62/63
- Floating Dock
- 2. 3. Middle Union
- 4 Seneca Streetscape
- 5. Blanchard Overlook 6.
- Marion Street Ped Bridge [Western to First]
- 7. Pool Barge



RELATED PROJECTS


- Seawall Related Elements.
- Aquarium Expansion
- PC-1 / PPM Entrance
- Bell Street Improvements
- North Portal Site Park
- Pike Street Hill Climb Improvements
- Blanchard Opportunity Site











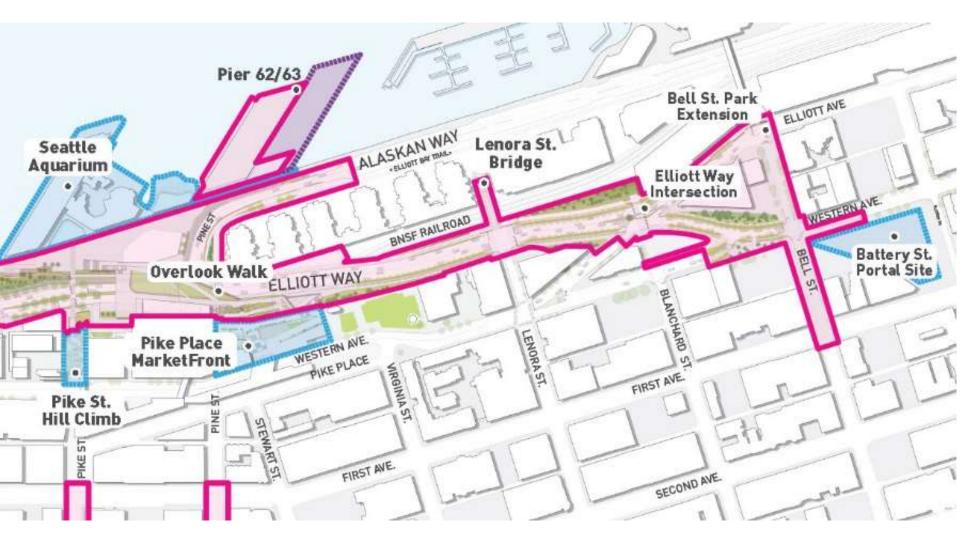






BELLTOWN NEIGHBORHOOD





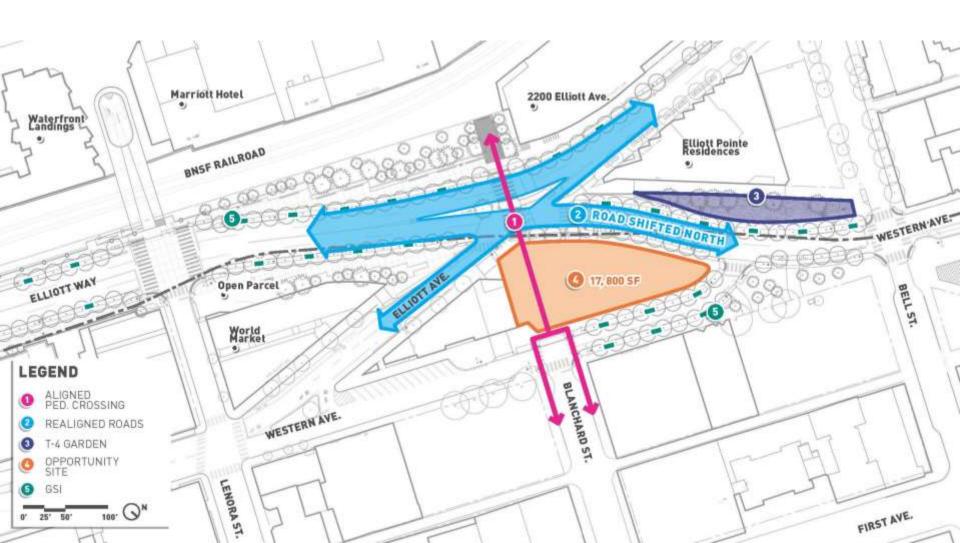
ELLIOTT WAY INTERSECTION INITIAL DESIGN





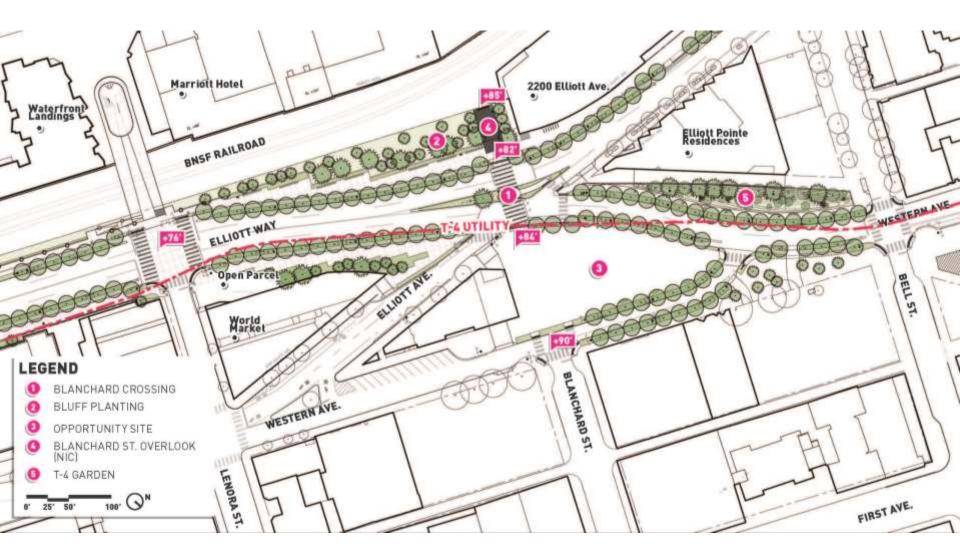
ELLIOTT WAY INTERSECTION REVISIONS





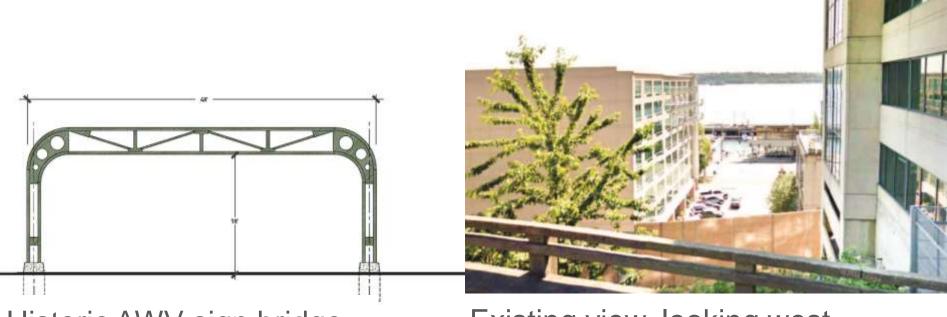
ELLIOTT WAY INTERSECTION CURRENT DESIGN





POTENTIAL RE-USE OF SIGN BRIDGE



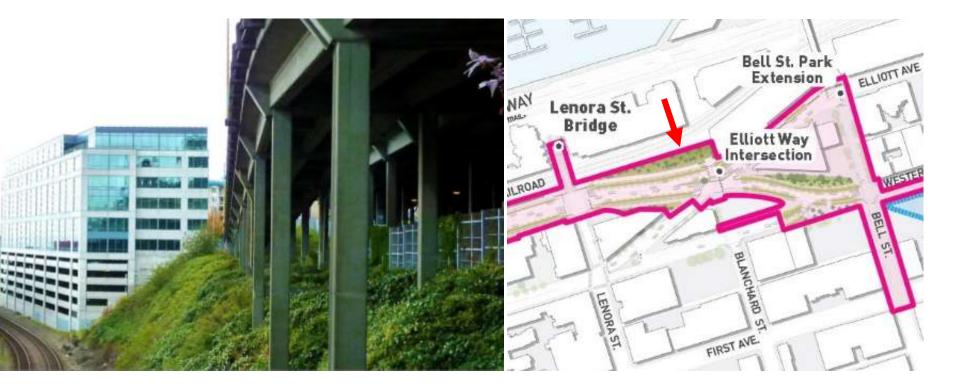


Historic AWV sign bridge

Existing view, looking west

BLUFF AT LENORA





ENVIRONMENTAL REVIEW



- Releasing Supplemental Draft Environmental Impact Statement (EIS)
- Will evaluate two new alternatives in response to comments received on Draft EIS:
 - 1. Narrower Alaskan Way that does not include dedicated bus lanes between Yesler and King streets
 - 2. A revised Overlook Walk to accommodate a potential Aquarium expansion

PUBLIC COMMENTS



- Anticipated Supplemental Draft EIS schedule:
 - Release Supplemental Draft EIS: April 18
 - Public comment period: April 18 May 18
 - Public meeting: May 10, Seattle City Hall
- Multiple ways to comment:
 - Online at waterfrontseattle.org
 - Email comments to sdeis@waterfrontseattle.org
 - Mail comments to the City
 - Submit comments in-person at the public meeting

PROJECT SCHEDULE



